PROTECTION OF THE GEODIVERSITY IN GREECE THROUGH THE INITIATIVE OF GEOPARKS: THE CASE OF CRETE

Dr Charalampos
Fassoulas/ Natural
History Museum of
Crete, Uni.
Crete/Hellenic
Geoparks Forum
Coordinator/
Coordinator of Psiloritis
UNESCO Global
Geopark



#### Content

- 1. Introduction for Geodiversity & Geosites
- 2. The Greek geoconservation legislation
- 3. The UNESCO Global Geoparks
- 4. The Cretan Geodiversity and Geoparks
- 5. Risks and Threats for Cretan geodiversity
- 6. Conclusions


## Geodiversity-Geological heritage

We call **geodiversity** the natural variety of earth materials (rock, minerals, fossils, soil), of geomorphology (rocks shapes, landforms, landscape) and of the processes that are forming these.

**Geosites** are distinct parts of geosphere with important geological or geomorphological value. They comprise **geoheritage**.

Geodiversity has a substantial contribution in the creation of the:


- Relief and landscape,
- Ecotopes
- Human societies and
- Civilization



## Geodiversity value

The value of geodiversity can be considered as:

- Intrinsic (being part of the Earth),
- Economic (raw material and resources),
- Cultural and aesthetic (landmarks...),
- Scientific (history of the earth and life)







## Threats to geodiversity

#### Geodiversity faces threats due to:

- Natural processes (erosion, atmosphere conditions...)
- Intensive use of raw materials,
- Big infrastructure development,
- Illegal extraction and trade
- Vandalism





### The present protection status


Protection of geodiversity under National Legislation in Greece:

- Law 1650/1986, for the "protection of Nature", as natural Monuments (never happened)
- Law for Sustainable development (2742/1999), decision of the Secretary General (Never used)
- Indirectly through the archaeological and forestry laws.
- More recently under the law 1907/2007 for the Studies for Geological Suitability in case of Spatial and Town Planning (used in Crete)

### The present status


#### Protected geosites in Greece:

- Samaria gorge and Olympus mountain as National Parks and Biosphere Reserves (biodiversity)
- Meteora as World Heritage Site for the Monasteries
- All caves as potential archaeological sites.



### The present status

- Only the Petrified Forest of Lesvos is protected strongly under the Ministry of Culture and Archaeological law.
- Also two geosites in Lesvos and Limnos isl.
- However, the Law 3937/2011 for Biodiversity protection, describes for first time geodiversity and geosites, and permits the protection of geoheritage as geosites-natural monuments and geoparks-nature parks.
- Though still many problems for implementation due to lack of several Ministry and Presidential decisions that are necessary.



## The new IGGP program: UNESCO Global Geoparks

On 17<sup>th</sup> November 2015 the General assembly of UNESCO approved the new International Geosciences and Geoparks Program nominating the UNESCO Global Geoparks



140 UNESCO Global geoparks exist at present at 38 countries, whereas 28 new applications were submitted in 2018



## What are the Geoparks (2)

#### Geoparks include:

- Areas of international geological and geomorphological values
- Areas of significant ecological, archaeological and cultural value
- Areas of extraordinary natural and aesthetic beauty
- Protected areas
- People and human activities



## What are the Geoparks (3)

#### Geoparks should have:

- Sufficient area for local sustainable dev.
- A strong and effective management structure
- Financial capability and adequacy
- A holistic management plan




## What are the Geoparks (4)

Geoparks have to develop actions on:

- Local promotion and information,
- Education for sustainability,
- Geoconservation,
- Geotourism and local sustainable development

Geoparks have to act as a network!

And are evaluated every 4 years!



### Geoparks and Geoconservation

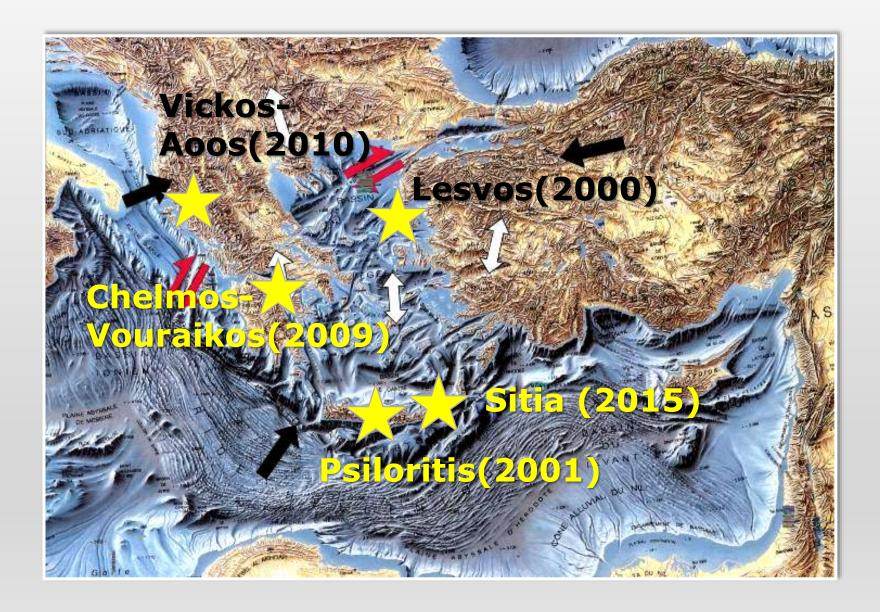
- Many geopark's management structure has the legal authority to undertake actions to conserve and protect geosites.
- In several EU and Asian countries exist National Geoparks as protected areas.
- All UNESCO Geoparks are obliged to protect in any way important geosites.
- All geoparks undertake actions to inform (publications, campaigns...) on the value and raise awareness on the need to protect geodiversity





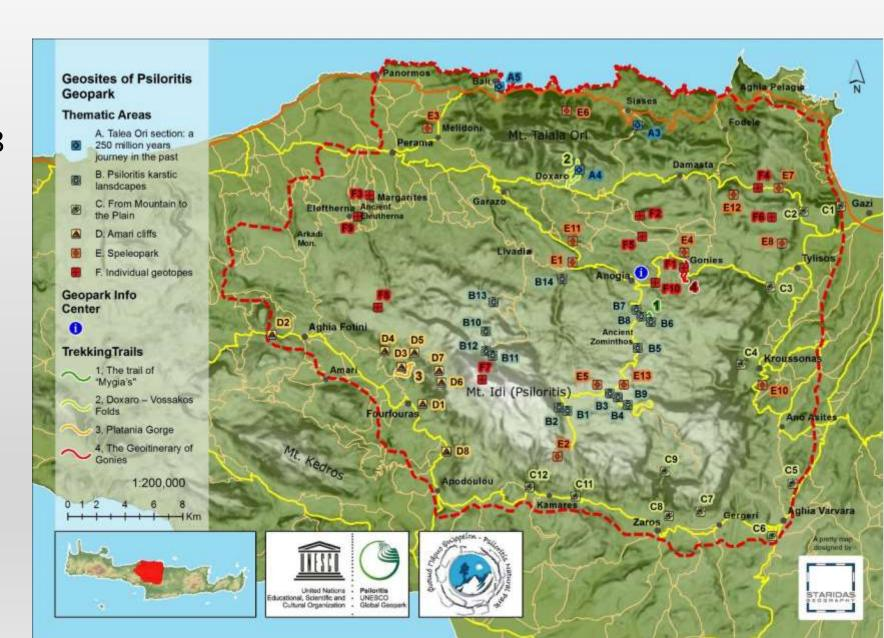
## The Hellenic geoparks

In Greece exist five UNESCO Global Geoparks



## Psiloritis geopark: features

It has an area of 1200 km2, extending in two former prefectures, and 8 municipalities. Includes Nature 2000 areas, Wild nature reserves, archaeological sites and 74 geosites.




# Cretan geoparks: Psiloritis


Almost the complete geological evolution of Greece and Cretan culture, together












# Psiloritis geopark: features



#### **Rock forms**




### Sitia geopark: features

It has an area of 540 km2, covering part of Sitia Municipality. Includes Nature 2000 areas, Vai Palm forest, Wild nature reserves, archaeological sites and about 100 geopoints.



# Cretan geoparks: Sitia

Active geodynamic processes, fossil sites, important ecosystems, coastal landscapes and local gastronomy








## Geosite inventory in Crete



NHMC has recorded more than 260 geosites all over Crete and we keep going...

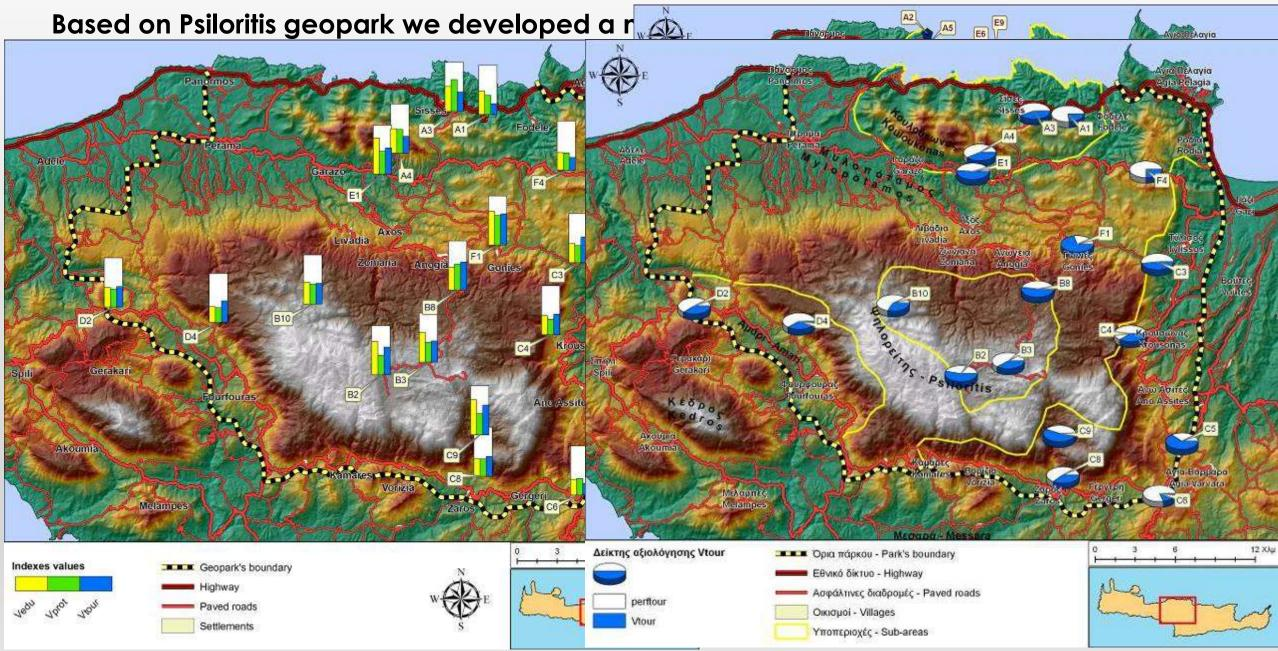
#### Geosite value



12 High aesthetic values9 High scientific and educational value4 Important for ecosystems4 Important for human activitiesMost are suitable for tourism and educational activities

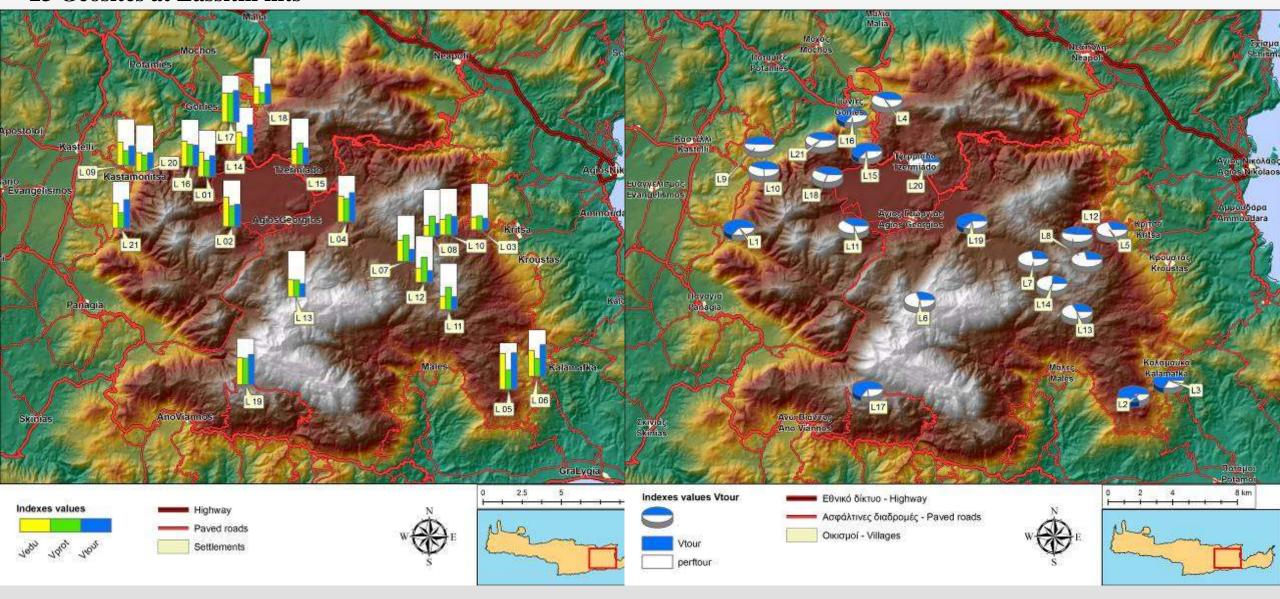


## Geosite quantitative assessment



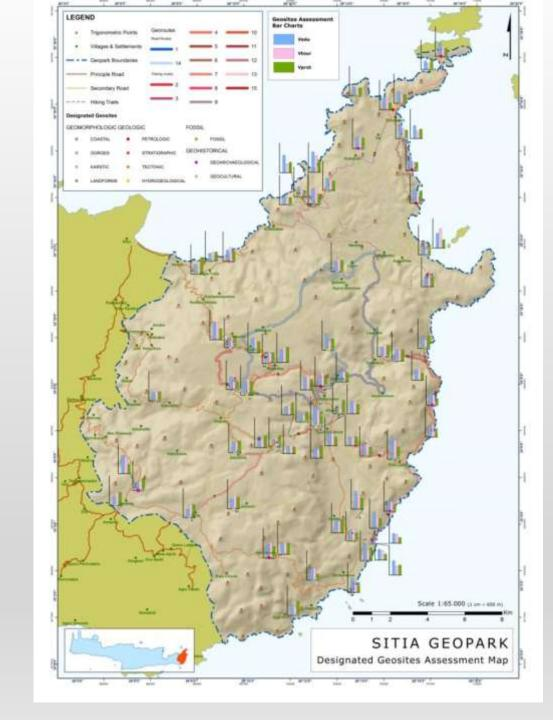
## Geosite quantitative assessment

23 Geosites at Lassithi mts



# Geosite quantitative assessment

67 Geosites assessed at Sitia geopark



## Cretan geosite protection

- At present, apart from the caves and Samaria gorge, no other geosite of Crete has a legal protection.
- Most geoparks in Greece, do not have legal geosite protection statuses.
- Based on the NHMC inventory several geosites have been included in the maps of the new Town Spatial Plans, but only as dots (no protection precautions).
- The geoparks in Crete inform, suggest good practices for inhabitants/visitors, monitor and hide in cases, their geosites





## Cretan geosite protection

Exhibition under **GEOIN** (INTERREG) project of Greek and Cypriot Geopark geodiversity in Athens. It will travel in Crete, Lesvos and Cyprus too.



## Cretan geosite threats

Cretan geosites have faced several threats and have been affected in several cases by:

- Natural processes
- Big infrastructures-development pressure
- Lack of protection status







## Cretan geosite threats

Cretan geosites have faced several threats and have been affected in several cases by:

- Illegal activities
- Vandalism





#### Conclusions

- Crete hosts a great and important geodiversity, expressed in two UGGps
- ➤ At present, legislation exists for geoconservation although several steps are still needed.
- > Cretan geosites have faced several threats and still face risks
- Cretan geoparks do not have the authority for direct geoconservation, however have undertake several initiatives for their protection and monitoring.
- ➤ Greek geoparks are in contact with Ministry of Environment to solve existing problems and protect geodiversity.

Thank you!